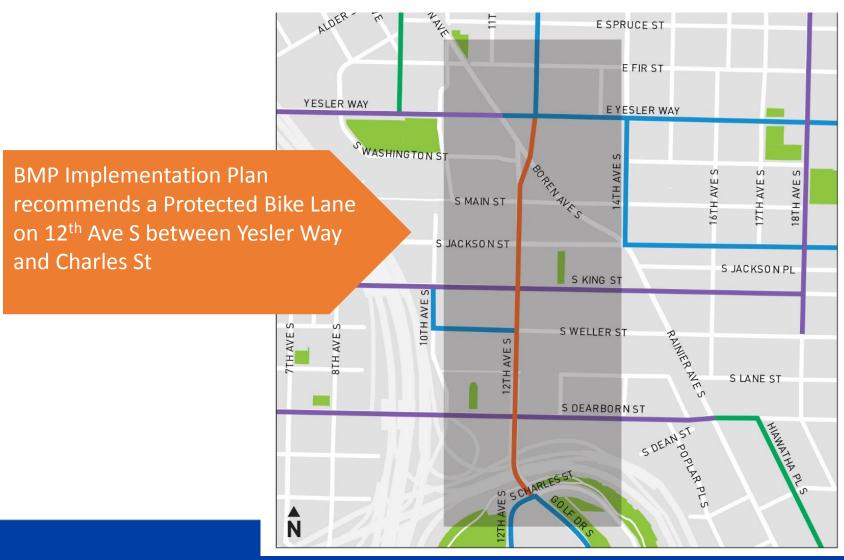


## **Meeting Goals**

- Introductions
  - Megan Hoyt Project Manager
  - Christiana Farrell Project Developer
  - Serena Lehman BMP Implementation Plan Program Manager
- Provide update on implementation of 12<sup>th</sup> Ave S PBL
  - Yesler to King
  - King to Charles
- Timeline and Challenges



## Bicycle Master Plan (BMP) Recommendations



- Existing bike lane
- Planned all-abilities bike facility
- Planned 12th Ave bike lanes
- Existing all-abilities bike facility
- Focus area

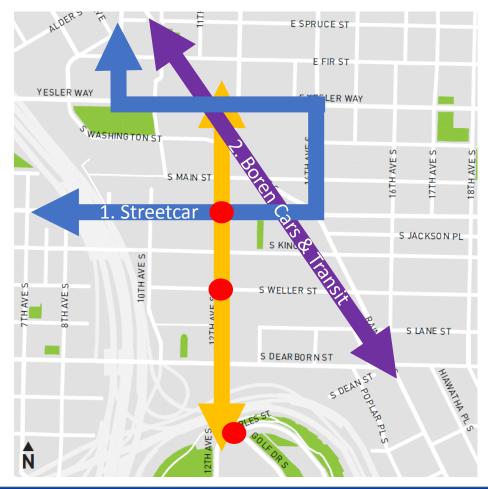


3

## **Typical Existing Cross-Section**



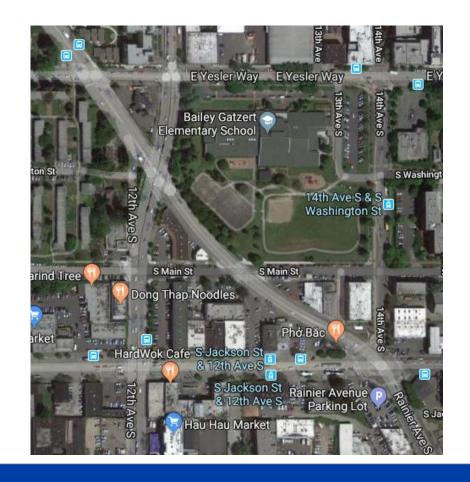
# 12th Ave / Boren Modal Constraints/Overlaps



Safety Hot Spot

#### **Modal Priorities**

- Significant investment in Streetcar speed and reliability at Yesler and Jackson
- 2. Transit needs on S Jackson St and on Boren Ave
- 3. Bicycle safety/mobility on 12th



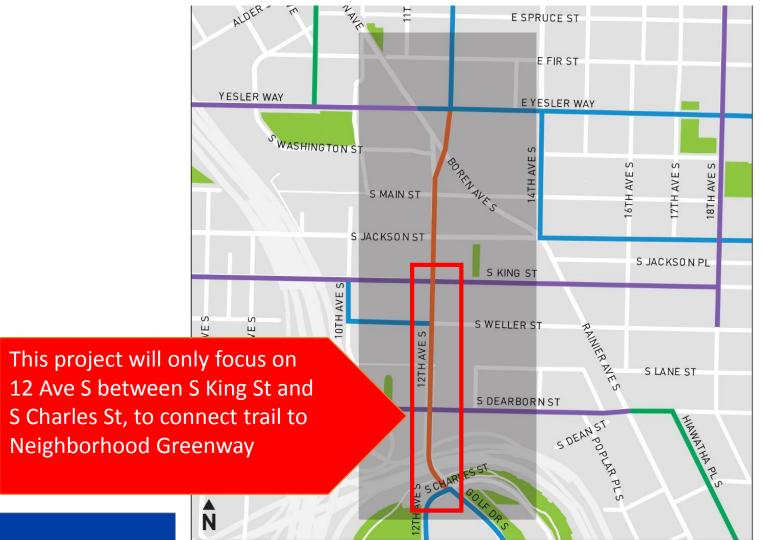


### **Modeling Results**

- Traffic model developed Yesler to Charles
  - One travel lane removed each direction for PBL
- Impacts to Yesler, Boren, and Jackson intersections add significant delay and queue lengths
  - Especially delays streetcar and transit
- Impact to King and Weller intersections is minimal



## Vision Zero 12<sup>th</sup> Ave S Project

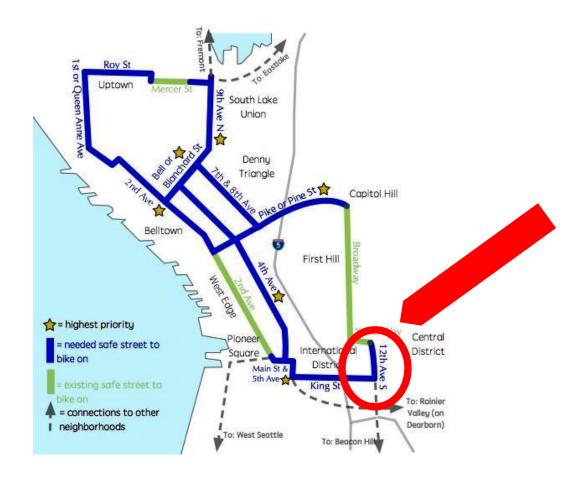


- Existing bike lane
- Planned all-abilities bike facility
- Planned 12th Ave bike lanes
- Existing all-abilities bike facility
- Focus area

Project Extents



## **Bicycle Advocate Priority Bicycle Investment**



**SDOT** 

#### **Proposed Scope**

- Safety projects:
  - S Weller St
  - S Charles St/Golf Dr S
- Protected Bike Lane: S King St to S Charles St to connect trail and Neighborhood Greenway
- Construct portions of S King St Neighborhood Greenway at King St intersection




#### **Transit Facilities**

- High ridership
  - Need for in-lane stops and efficient bus routes with minimal delay
- Transit dependent populations
  - SIHB, Navigation Center
  - Longer dwell times
  - Not able to add SB in-lane stop
- High number of transfers to S Jackson St



## Parking / Loading Needs

- Consistent business needs for freight loading with limited possibilities
- Concerns about reducing parking in Little Saigon Neighborhood
  - Park development
  - New residential and business construction





12

### **Land Use Development**

- Land use changes nearby
- Impact on traffic volumes and turning movements
- Adjacent properties
  - New Park
  - S King St developments & 10<sup>th</sup>/Jackson development
  - SIHB Building
  - Navigation Center
- Yesler Terrace



#### **Timeline**

- February/March 2019 Return to SBAB with Scope Details
- Q1 2019 Finalize Scope
- 2019 Design
- 2020 Implementation (Late Summer)

**SDOT** 

## **Questions?**



